## **SOUTH DOWNTOWN REVITALIZATION PLAN**

## COMMUNITY MEETING #1

For the Lincoln Community Foundation & the South Downtown Investment Fund

H3 STUDIO PROJECT TEAM

H3 STUDIO | DEVELOPMENT STRATEGIES : SINCLAIR | HILLE ARCHITECTS

May 7, 2015

### AGENDA

### INTRODUCTION, PROCESS & PRODUCTS

## COMMUNITY HISTORY & PLANNING CONTEXT

### EXISTING CONDITIONS

DRAFT ISSUES & IDEAS

DISCUSSION & NEXT STEPS...







CAN AREA AC

# INTRODUCTION, PROCESS & PRODUCTS

PLANNING PROJECT KEY OBJECTIVE...

The intention is to develop a long range plan for the continued revitalization of the South Downtown area defined by M Street in the north, 17<sup>th</sup> street in the east, A Street in the south, and 6<sup>th</sup> Street in the west.



## INTRODUCTION CONSULTANT TEAM: FIRMS

#### H3 Studio PRIME CONSULTANT

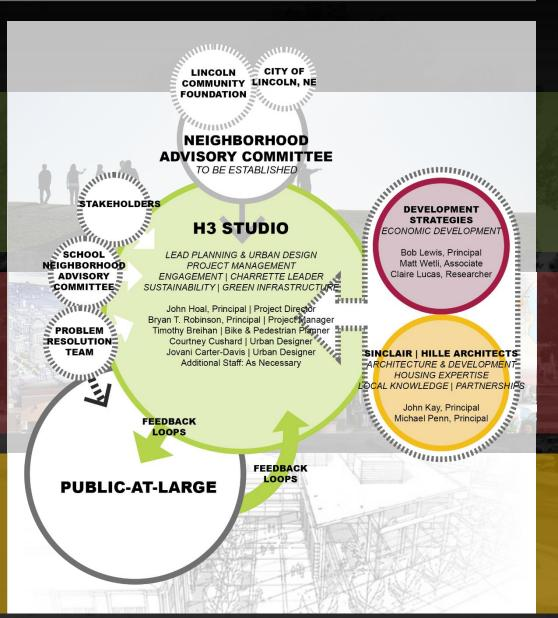
- LEAD PLANNING & URBAN DESIGN
- PUBLIC ENGAGEMENT | CHARRETTE LEADER
- SUSTAINABILITY | GREEN INFRASTRUCTURE
- PUBLIC SPACE, PARK & STREETSCAPE
- PROJECT MANAGEMENT

#### **Development Strategies** SUB-CONSULTANT

- MARKET | ECONOMIC RESEARCH
- ECONOMIC PROGRAMS & INCENTIVES
- DEVELOPMENT PROGRAM
- IMPLEMENTATION STRATEGY

### Sinclair | Hille Architects SUB-CONSULTANT

- ARCHITECTURE | DEVELOPMENT
- HOUSING EXPERTISE | CIVIC BUILDINGS
- LOCAL KNOWLEDGE | PARTNERSHIPS




PLANNING PROCESS MAJOR SCOPE ELEMENTS...

## **SCOPE OF WORK**

We are proposing a three (3) phased work plan centered around an on-site five (5) day community charrette!

1.0 Pre-charrette
 2.0 Charrette
 3.0 Post-charrette









## PLANNING PROCESS ENGAGEMENT SCHEDULE

**On-Site Field Surveys (Feb 2-6)** 

On-Site Stakeholder Interviews: Initial (Feb 4-5)

On-Site Follow-Up Interviews & Steering Committee Meeting #1 (Apr 7-8)

### On-Site Two (2) Day Kick-Off Event (TODAY!)

- Neighborhood Tour
- Steering Committee Meeting #2
- Community | Public Work-Session #1

### On-Site Two (5) Day Community Charrette (June)

- Community | Public Work-Session #2
- Municipal Stakeholder Interviews
- Steering Committee Meeting #3
- Community | Public Work-Session #3

### On-Site Two (2) Day Community Charrette (T.B.D.)

Final Community or Committee Work-Session









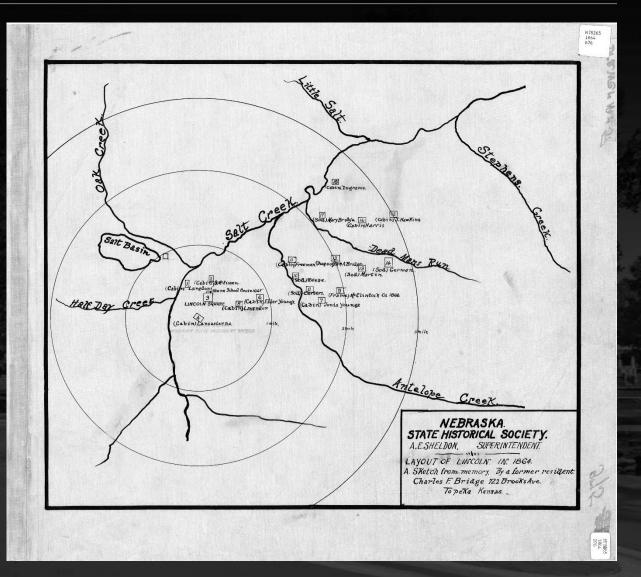
## COMMUNITY HISTORY

"The first settlers in Lancaster County were **attracted here by the fame of the Salt Basin**, which in that early day had extended as far east as Plattsmouth and Nebraska City. The early settlers near the **basins made many fanciful pictures of the wealth** to be obtained from these same basins, and **pictured to themselves a great city built** near by, whose great source of wealth should be the working of the 'salt wells.'

Newspaperman Samuel D. Cox with A. B. Hayes, in their *History of the City of Lincoln Nebraska* (1889)

1859: Nebraska Territory was only 5 years old when settlers near the salt basin met to organize Lancaster County.

Salt was extremely important to Lancaster settlers. Bagged and hauled to Nebraska City, the commercial potential of Lancaster's salt was never great, and was extinguished when J. Sterling Morton developed his salt mines in Kansas.




### 1864

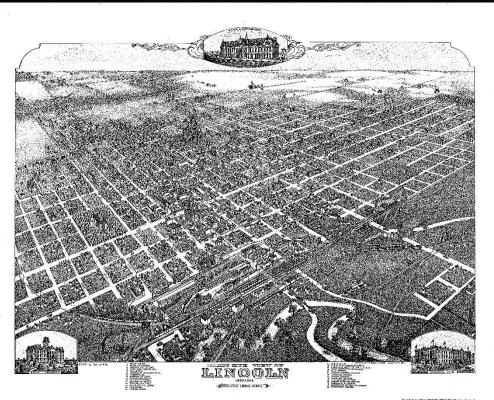
Source: Edward Zimmer, Ph D., Historic Preservation Planner

To insure a firm economic foundation for the capital, the legislature located not only the state government in Lincoln but also other major state institutions -- university, penitentiary, and insane asylum.







A substantial town site was platted, with **wide streets, park** land, a campus for the yet-tobe-founded state university, and an ample capitol square. These key locations were emphasized by giving the streets that approached them extra width. Land was set aside for a county courthouse, market square and city hall, churches, a high school, five elementary schools, and a state historical and library association. Nearly 3,000 house lots and 400 business sites were also provided.




vien hande aller and a state of the state of





The Nebraska State Capitol, the product of a nationwide design competition won by New York Architect Bertram Grosvenor Goodhue in 1920. Constructed in four phases over ten years from 1922-1932, the building, with furnishings and landscaping, was completed at a cost just under the \$10 million budget and was paid for when finished. To decorate the building, Bertram Goodhue selected Lee Lawrie, sculptor; Hildreth Meiere, tile and mosaic designer; and Hartley B. Alexander, thematic consultant for inscription and symbolism.

Source: capitol.nebraska.gov/index.php/building/history/nebraska-capitols





Source: National Register of Historic Places

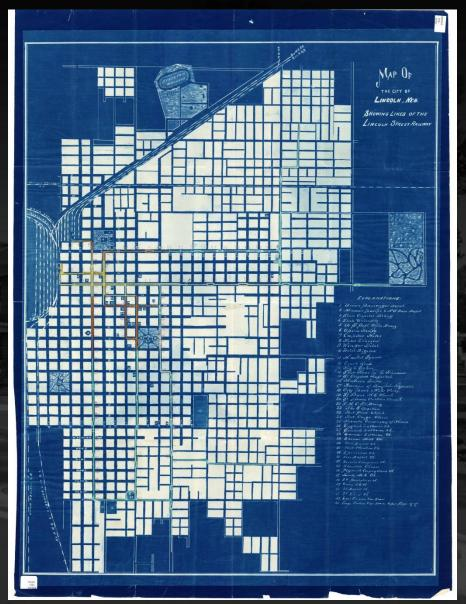
Lincoln has had a public transit system since 1883, when Lincoln Street Railway initiated the first horse-car line with a 5 cent fare. Lines were quickly added to South Street and east to 27th Street.

At its peak, Lincoln employed 200 horses and operated 37 cars on more than 18 miles of track.



Streetcars (1883-1925)

- Lincoln Street Railway Company begins first horse-drawn streetcar line between Burlington Depot and 13<sup>th</sup> and O Street.
- Capital City Street Railway also begins operations
- Lincoln Belt Line, South Lincoln Street Railway Company and Rapid Transit open in 1887
- In 1890, there are five streetcar companies with 54 cars, 92 employees, 31.6 miles of track and 1,744,784 passengers annually
- In 1891, electric streetcars start operating
- Street lines begin to link several colleges, which were formed on the outskirts of Lincoln
- 1906: last horse-pulled streetcar ceases operations



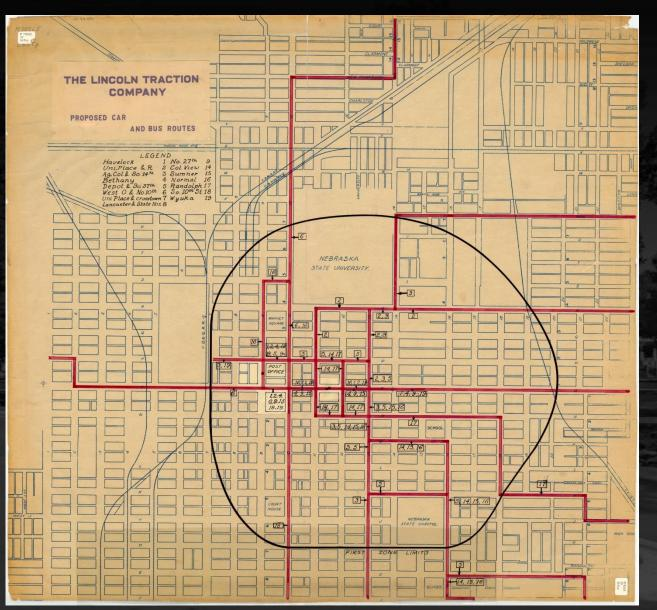
Source: www.lincoln.ne.gov/city/plan/reports/mmt/finrpt/5b1.pdf

1926-1930: buses begin to replace streetcars throughout the city

The Lincoln Traction Company starts its first bus routes between Downtown and University Place and by 1927, they have added three more bus routes

By 1945, the last street car lines, Sheridan Boulevard line , Sheridan Boulevard line to College View, and the Randolph Street line, are to College View, and the Randolph Street line, are shut down.

The peak annual patronage of buses and streetcars is reached this year at of buses and streetcars is reached this year at 11,674,000 passengers.

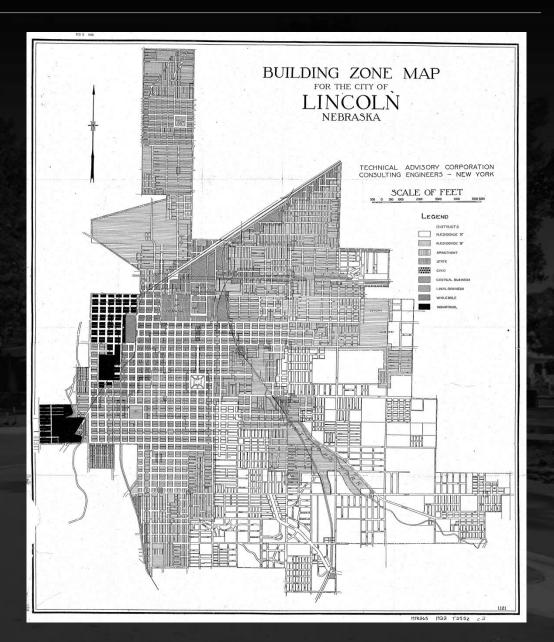


#### Source: www.lincoln.ne.gov/city/plan/reports/mmt/finrpt/5b1.pdf



Lincoln, NE 1889

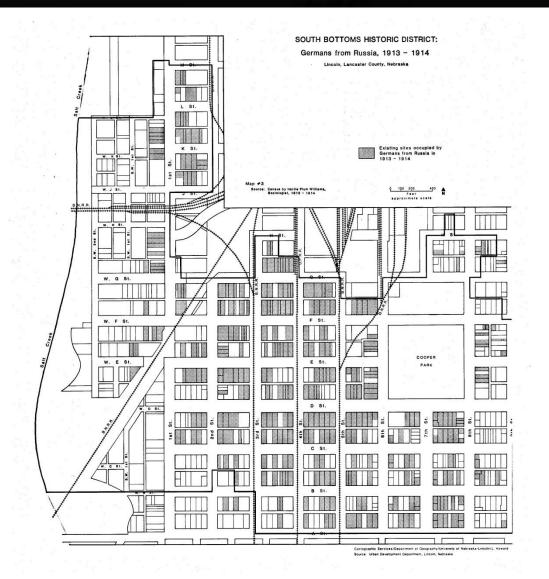
- In the early 1920s the Chamber of Commerce commissioned studies which proposed zoning regulations, which were adopted in 1924.
- State legislation extended the city's zoning jurisdiction three miles beyond its corporate limits in 1929, creating a potent tool for the community to guide its growth.
- These first steps toward city planning were expanded in 1948 with the creation of a Planning Commission, followed in 1952 by the adoption of the community's first Comprehensive Plan

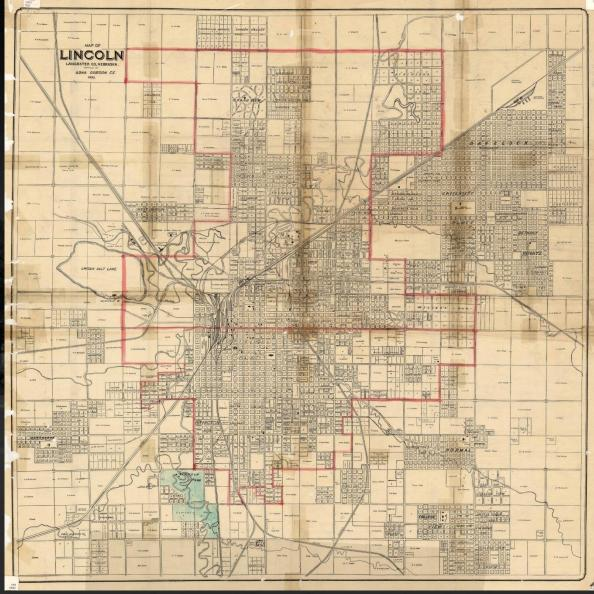




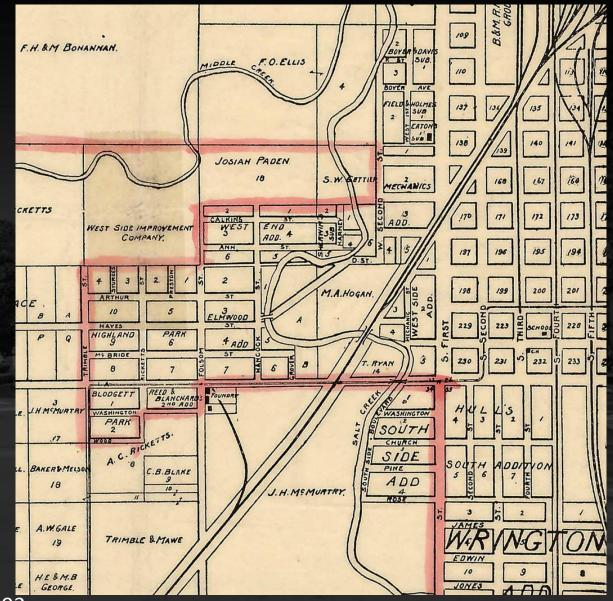


The worldwide depression in the 1890s hit Lincoln hard, resulting in a population decline to 37,000 by 1900. The arrival of a significant influx of Germans from Russia, who became Lincoln's largest immigrant community, helped bolster the city in the early decades of the 20th century. Their distinctive churches and houses are recognized in the South Bottoms Historic District, listed on the National **Register of Historic Places.** 





Lincoln, NE 1893



Lincoln, NE 1893

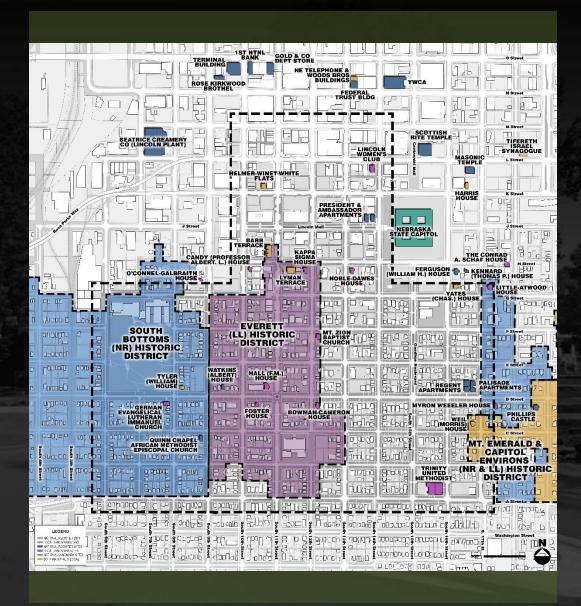
## EXISTING CONDITIONS HISTORIC ASSETS

### **Historic Districts**

- National Historic Districts (Blue)
- Local Landmark Districts (Dark Purple)
- Both NH & LL (Dark Orange)

### **Historic Buildings & Structures**

- National Register Sites (Dark Blue)
- Local Landmark Sites (Light Purple)
- National Landmark Sites (Teal)
- Both NL & LL (Light Orange)




## PLANNING CONTEXT

## PLANNING CONTEXT APPLICABLE TO THIS PROCESS

## CONTEXTUAL PLANNING AREA

## PLANNING DOCUMENTS & REPORTS

## **REDEVELOPMENT PLANS & AREAS**



## PLANNING CONTEXT APPLICABLE TO THIS PROCESS

CREEKS FLOODPLAINS RAILROADS STREET NETWORK TRAIL NETWORK PARKS & OPEN SPACE SCHOOLS & INSTITUTIONS COMMERCIAL DISTRICTS MAJOR PLANS PHYSICAL & SOCIAL CHALLENGES



## PLANNING CONTEXT APPLICABLE TO THIS PROCESS

## CONTEXTUAL PLANNING AREA

## PLANNING DOCUMENTS & REPORTS

## **REDEVELOPMENT PLANS & AREAS**

4				Deserve		. 42		-				-			treet
,c			WEST	Ę		11		O STREE	FACADE	PROGRA			17	1	BTH & P
ĺ		RE	DEVELOP												AREA
					۶Ę		оск 68 г	2.8-27	Lz	C.	CP []				
			Per		BLOCK										OJECTS
/	21	-		AREA	85 R.P.	E'						Center C			
	2000	ЛП		Pre	1 annu					13TH & L R.A.				LS	treet C
			HAYN	MARKET				ti.				economon a			treet
		8		BORHOOD				LANDMAR			200 000000				
	Roan Parto W				J Street			Beeseeeeee	LINCOL						treet
ľ		/_rP			لن— 0 عا1			RI CO	EDEVELO	PMENT AF					명이다면 명·대 도
- 1		14	875	BUC 8	H Street				ម្រាម ពិភាព		00000000000000000000000000000000000000	Biossesson			
ت ت			31	Get D					DOWNT	OWN			(C-AUL)	장미	ම් දේ මංකයේ
¢) Γί						Real Real Provide Strain Provide Str	왕일 <mark>-</mark>	PPP			出出				troot and a second
	ם מסכנ	Longo		HLL	<u> מייכיוו</u>	Faller	5.5		भिवनी		Emd		<u>Pn's</u> P	Ę.	
- 1	נתעםר	C) Dolca	<u> </u>	$\sim$					PP					3,2000	¢¤-
	930 D D D 92 U S D 92 U S D	ener Biool	b-K		පිංගයි. පුළු	<sup>b</sup> PF			AKI		(සිට වෙයි) (පාලාංචා	10000	l zołaż Vour c		
			5	$\leq$	C.C.	20-0-02		Sur S	EPOS B			5-010	80 FG		асыд - Парияс
100 March 100 Ma	000 ap	00orbol	은 국 야당	Enoral E			000	1 Τ Π Π Π Π Π Π		CAPITOL	Brin-9	P03162	10530		troot
o d	Ponne	97 n DC	unt: D	al odu	ຕິພາເຕັ	1070 3		E.com		MENT AR	EAJ ES			d.baf)	100 C
	a Die Die A			វ្មី តារារដ្ឋ	indades Subudi	00512	Murity;	[]	tho <u>d</u>	o prod	Edo to Est	מימחר מימחר	란만일		CCC3
		ໝົກເອລິ	ခါးပဲထ	ดีใช้กิดจ	Sindual	140 mail	10 mil	652		(Smr C	Enne)	Baco	Bar	arri,	ndan2 (
testa e contesta	<u>-</u>		30.000		pong Bong	문가년 김국 영		9940 8, ng					Bold	1000	00000
	i d'uni	LOC E	מינימנים באניימנים	Summer and Street Stree	06 1019 06 1019	(1900-000) (1900-000)	B.La.J.B	en e	0 4054 1 2005	DLLari morti	Loco al				PQDEI⊐ r treet
5		R	8-101La		0 0		: Rips	9-11-9 ⊐op⊏1:	n opnS	1 00 00 00 00 1 1 1 1 1 1 1 1 1 1 1 1 1	20000000 20000000 80000000		2000 C. 0 2001 U.D.	- <u>0</u> -0-0 - 0-0-0	
	LEGEND	1 35		23000			iloul d			; 190(197-1€	בכלותםם: גרוליתיםם:	_	10000000	" WASHI	
	DISCUES ON LOOKO NEGOTA TONS LOOKIG ACTIVE NPLETED PROJECT	. 8			000000	dan Gab	3-006				מטתםחיםט מטתםחיםט	սերըները	0a⊐ bae	10	- 0
10			(			dimension in the local	d Internet in the		0	-	D. COULDOR	000 . P	Jam V	in I	C D-

## PLANNING CONTEXT APPLICABLE TO THIS PROCESS

## PLANNING DOCUMENTS & REPORTS

- 2014 Lincoln Vital Signs Report
- 2014 Business Conditions & Indicators Report
- 2014 Downtown Lincoln Annual Report
- 2014 Public Bldg Commission Facilities Report
- 2014 The Rise of Innovation Districts
- 2014 CIP FY 2014/15 to 2019/20
- 2014 Annual Action Plan: FY 2014
- 2013 PlanBIG (UNL) Master Plan
- 2013 Lincoln Economic Dashboard
- 2013 Complete Streets Annual Report
- 2013 South Haymarket Development Study
- 2012 Lincoln Downtown MP Update
- 2011 LPlan 2040 Comprehensive Plan
- 2009 Downtown Lincoln Parking Study
- 2009 Blight & Sub-Standard Area Study
- 2008 South Capitol Redevelopment Area
- 2007 Bike Lanes Study (11<sup>th</sup> & 14<sup>th</sup> St.)
- 2005 Downtown Lincoln Master Plan
- 2004 Antelope Valley Redevelopment Plan
- 1997 Focus Area Action Plans

				الحظ الله		لكا الك		- O Street
		Le P						
		FAC			<u>J</u> E	<u>e</u> j –	E	N Street
								ANTELOPE CREEK PROJECTS
A	며비	E						
	SOUTH	ПF						
	HAYMARKET NEIGHBORHOOD STUDY				n (uw) R (ED)			K Street
A STATE OF		J Street	뷔티					J Street
H T K		H Street		1000 I m	ने दिन्द्रां व			
	e - San D		- 3.7		PLAN 2009	<b>-</b>	ENT C	
								O Street
ο το πο			[그] 왕역 [] 제신 유규형	भ्या (कर्म्य सार्मे रच्चन				
		8.001 3.1			ी सम्बद्ध		04050 Ph: j.₽ 01 j.₽	G Street
solution 2 booling fr Solution 2 Solution 2 Solutio			ni filis PROJI		REA	동tral ( CATA)	Pn 5₽ 0 9−00 2 13455 3	
h Juan z Lowia Constant S			ni filis PROJI		REA	동tral ( CATA)		
1 1000 2 1000 1 1000 2 1000 1 1000 2 1000 2 1000 2 1			Int. 5.125 2013 F C PROJE 2113 SUIT 300 CO 300 CO 2010 SUIT			2042) (0405) 2047) (0405) (0405) 2047) (0405) (0	ि -1	
1         1	2 - 20 μ 2							
1         1			Int. 5.125 2013 F C PROJE 2113 SUIT 300 CO 300 CO 2010 SUIT	ECTE AT		2042) (0405) 2047) (0405) (0405) 2047) (0405) (0		
1         1	C e of c correcte note D no obse strate D no o							
1         101000         Lonio           1         101000         Lonio           2         2         2           2         2         2           2         2         2           2         2         2           2         2         2           2         2         2           3         2         2           4         2         2           4         2         2           4         2         2           5         2         2           4         2         2           5         2         2           6         2         2           6         2         2           7         2         2           6         2         2           7         2         2           6         2         2           7         2         2           8         2         2           9         2         2           10         2         2           10         2         3	naared Supplies Super I apopt Super I apopt Super I apopt Super I apopt Super I apopt Super I Super I Super I Supplies S							
<ul> <li>A Juno C Louis</li> <li>A Juno C Louis<th>oppone à church angres construction angres con</th><th></th><th></th><th></th><th></th><th></th><th></th><th></th></li></ul>	oppone à church angres construction angres con							
1         JUJURU C         London           000000000000000000000000000000000000								

## PLANNING CONTEXT APPLICABLE TO THIS PROCESS

## REDEVELOPMENT PLANS & AREAS

### COMPLETED

- Various Projects in Downtown Lincoln
- 11<sup>th</sup> Street Streetscape Project
- Cornhusker Square Redevelopment Project
- Lincoln Star Buildings Redevelopment Project

### ACTIVE

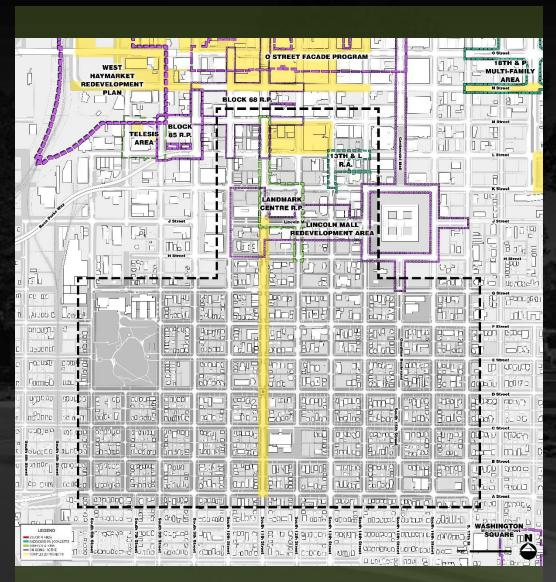
- Lincoln Mall Redevelopment Project
- West Haymarket Redevelopment Project
- Block 85 Redevelopment Project
- Block 68 Redevelopment Project
- O Street Façade Program

### **IN-NEGOTIATIONS**

- Telesis (Meadowgold) Redevelopment Project
- Landmark Centre Redevelopment Project

### **IN-DISCUSSION**

- 13<sup>th</sup> & L Redevelopment Project Area
- 13<sup>th</sup> & P Multi-Family Area



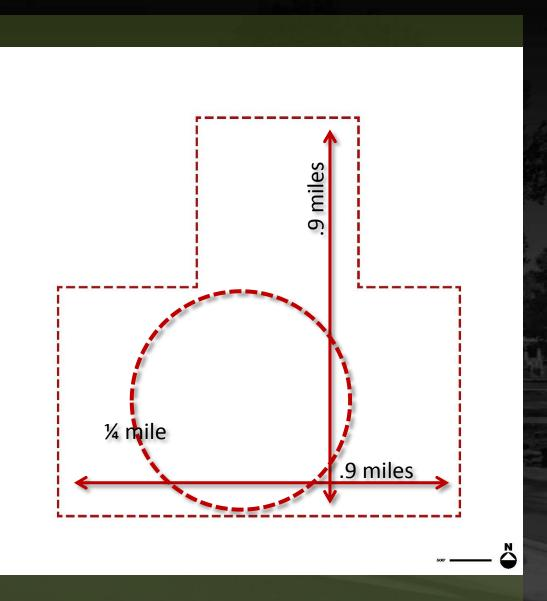
## EXISTING CONDITIONS

EXISTING CONDITIONS BASICS OF THE STUDY AREA

### **PROJECT AREA**

# 390 Ac

86+ Blocks .9 Mile East | West .9 Mile North | South



## EXISTING CONDITIONS FIELD SURVEYS & OBSERVATION

## CONDITIONS OCCUPANCY MATERIALITY TYPOLOGIES HEIGHT GROUND FLOOR USES

## SUMMARY BUILDING CHALLENGES

- POOR CONDITIONS BLDGS
- SLIP-IN APARTMENT BLDGS
- SUBDIVIDED BLDGS
- LOW BUILDING DENSITY

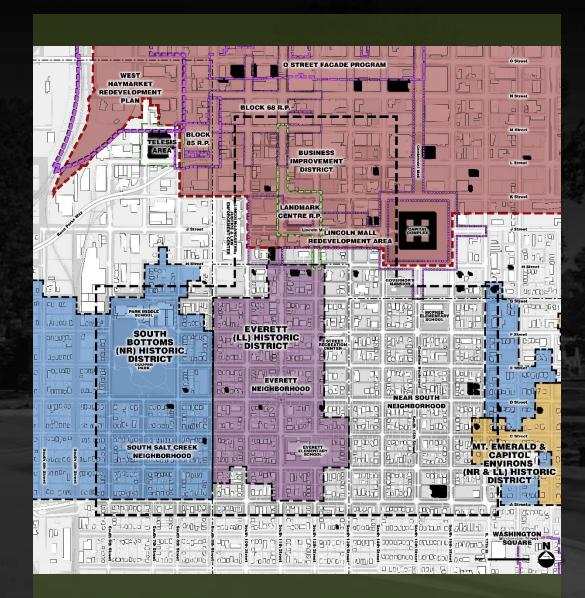


## EXISTING CONDITIONS GIS DATA & INFORMATION

## ZONING DISTRICTS HISTORIC ASSETS SPECIAL DISTRICTS NEIGHBORHOOD ASSOC.

# SUMMARY ORGANIZATION & REGULATORY CHALLENGES

- OVERLAPPING REGULATIONS &
   SPECIAL DISTRICTS
- HISTORIC RESOURCES
   DISTRIBUTED THROUGHOUT
- MAJOR ADJACENT
   REDEVELOPMENT AREAS

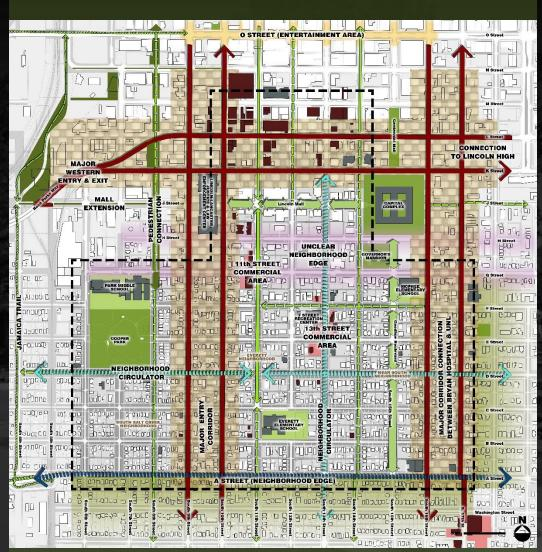


## EXISTING CONDITIONS GIS DATA & INFORMATION

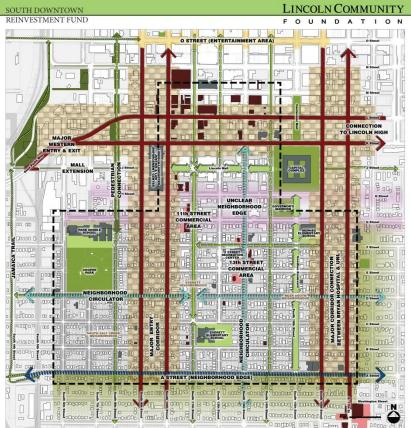
STREETS CIRCULATION ACCESS & PARKING PUBLIC TRANSPORTATION BICYCLE FACILITIES PEDESTRIAN FACILITIES PUBLIC SPACES VEGETATION & CANOPY

# SUMMARY DISTRICT CHALLENGES

- HEAVY VOLUMES OF TRAFFIC
- MAJOR DIVIDING ROADWAYS
- SCATTERED COMMERCIAL AREAS
- UNCLEAR DISTRICT BOUNDARIES



# SOUTH DOWNTOWN REVITALIZATION PLAN



#### SOUTH DOWNTOWN REVITALIZATION PLAN

LINCOLN, NEBRASKA

SOUTH DOWNTOWN

REINVESTMENT FUND





PPROXIMATELY 1162 BUILDINGS IN THE AREA :: 262 MULTI-FAMILY BUILDINGS (22%) :: 11% OF ALL MULTI-FAMILY BUILDINGS ARE IN POOR CONDITION :: 598 SINGLE FAMILY DWELLINGS :: 30% OF ALL SINGLE FAMILY DWELLINGS ARE IN POOR CONDITION

#### **BUILDING CHALLENGES**

#### unclear district boundaries = major italfric on coupler streets = cut-tribouch streets = scatterd commercial areas = edge between neighborhood an downtown = competing entertainment area (o street) = neighborhood edges = multiple civic amenities DISTRICT CHALLENGES

PREPARED BY

# ECONOMIC DEVELOPMENT

# Key Issues for Enhancing Marketability of SoDo

- 1. There is a need to reduce *CRIME*.
- 2. There is a need to promote *ECONOMIC UPWARD MOBILITY.*
- 3. There is a need to increase the rate of *HOMEOWNERSHIP*.
- 4. There is a need to preserve the *HISTORIC CHARACTER* of the neighborhood.
- 5. There is a need to improve **DETERIORATING CONDITIONS.**
- 6. There is a need to increase **PROPERTY VALUES.**

- 7. There is a need to **ATTRACT MORE RESIDENTS** to SoDo and Lincoln's urban core.
- 8. There is a need to attract **NEW JOBS** to Downtown.
- 9. There is a need to promote *PLACEMAKING*.
- 10. There is a need to improve the **RETAIL ENVIRONMENT**.
- 11. There is a need to *INCENTIVIZE* real estate development.
- 12. There is a need to improve the **PEDESTRIAN EXPERIENCE**.

# DRAFT CONSENSUS ISSUES



## **DRAFT ISSUES CATEGORIES**

From the stakeholder interviews and advisory committee meetings we compiled a list of Consensus Issues that were compiled into larger categories...

- 01| CONTEXT: CITY & DOWNTOWN
- 02| NEIGHBORHOOD STRUCTURE, CHARACTER & ECOLOGY
- 03 ACCESS, CIRCULATION, & PARKING
- 04| BUILDING TYPES & OWNERSHIP
- 05| LIVABILITY, WELL-BEING & SAFETY
- 06| COMMUNITY SERVICES, AMENITIES & HEALTH
- 07| ARTS, CULTURE, & EDUCATION
- 08| OPPORTUNITY, INNOVATION & PROSPERITY
- 09| GOVERNANCE, MANAGEMENT, & FUNDING

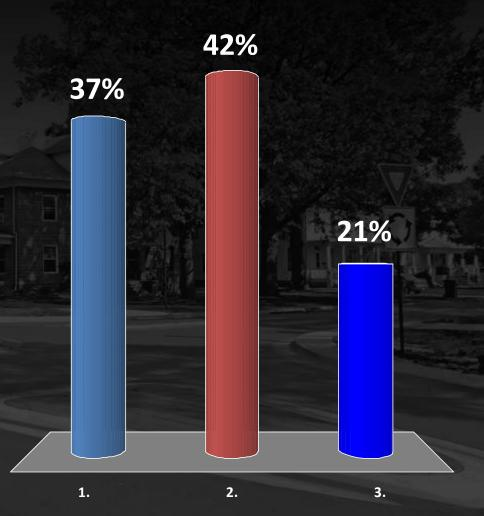
## DRAFT CONSENSUS ISSUES 01| CONTEXT: CITY & DOWNTOWN

- Lack of amenities in the SoDo and Lincoln's urban core to attract more residents.
- Lack of wide range quality housing to enhance marketability of SoDo.
- Lack of availability of new jobs to attract potential residents to Downtown.



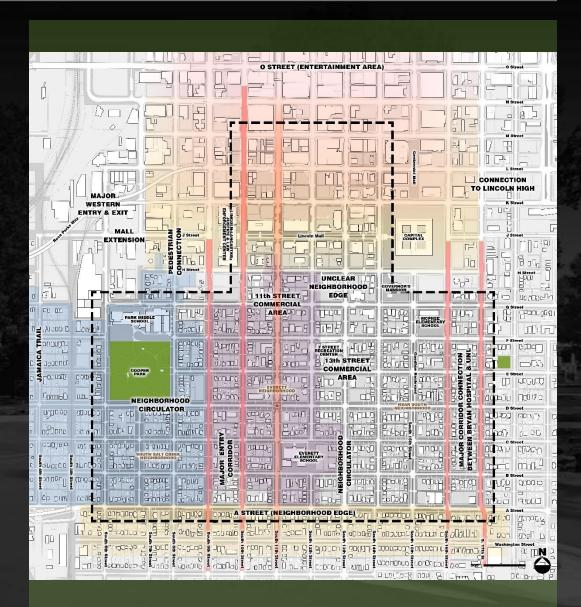
# 01 | Context: City & Downtown Pick your top 2 concerns!

- 1. Lack of amenities in the SoDo and Lincoln's urban core to attract more residents.
- 2. Lack of wide range quality housing to enhance marketability of SoDo.
- 3. Lack of availability of new jobs to attract potential residents to Downtown.



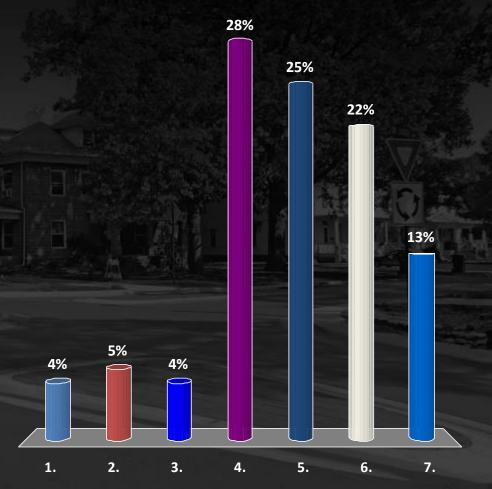
## DRAFT CONSENSUS ISSUES 02| NEIGHBORHOOD STRUCTURE, CHARACTER, & ECOLOGY

- Historic districts and neighborhoods are not aligned.
- Lack of clarity of SoDo's boundaries and adjacent neighborhoods.
- Lack of clear edge between neighborhood and downtown.
  - Lack of investment in the streets, alleys, and parks.
- **Poor quality lighting** on streets, alleys, and parks.
- Poor pedestrian experience and safety due to wide, high traffic streets.
- Lack of usable parks distributed throughout the neighborhood.



# 02 | Neighborhood Structure, Character & Ecology Pick your top 2 concerns!

- 1. Historic districts and neighborhoods are not aligned.
- 2. Lack of clarity of SoDo's boundaries and adjacent neighborhoods.
- 3. Lack of clear edge between neighborhood and downtown.
- 4. Lack of investment in the streets, alleys, and parks.
- 5. Poor quality lighting on streets, alleys, and parks.
- 6. Poor pedestrian experience and safety due to wide, high traffic streets.
- 7. Lack of usable parks distributed throughout the neighborhood.



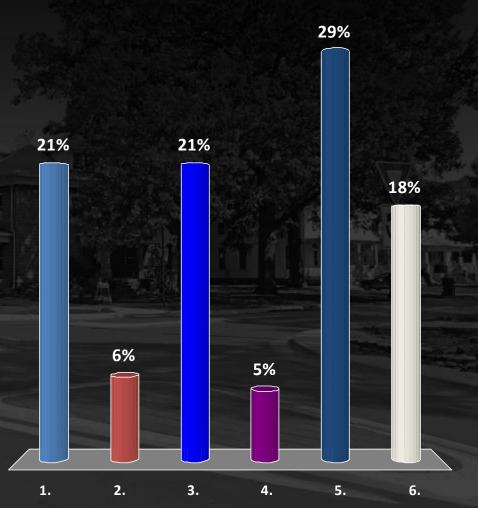
## DRAFT CONSENSUS ISSUES 03| ACCESS, CIRCULATION, & PARKING

- High traffic volume on 9<sup>th</sup> and 10<sup>th</sup> Streets.
- Medium traffic volume on 16<sup>th</sup> and 17<sup>th</sup> Streets.
- 9<sup>th</sup>, 10<sup>th</sup>, 16<sup>th</sup>, and 17<sup>th</sup> Streets act as barriers.
- Low traffic volume on 13<sup>th</sup> and A Streets.
- Limited access to efficient & effective public transportation.
- A shortage of structured & onstreet parking north of H Street.



# 03 | Access, Circulation & Parking Pick your top 2 concerns!

- High traffic volume on 9<sup>th</sup> and 10<sup>th</sup> Streets.
- Medium traffic volume on 16<sup>th</sup> and 17<sup>th</sup> Streets.
- 3. 9<sup>th</sup>, 10<sup>th</sup>, 16<sup>th</sup>, and 17<sup>th</sup> Streets act as barriers.
- 4. Low traffic volume on 13<sup>th</sup> and A Streets.
- 5. Limited access to efficient & effective public transportation.
- 6. A shortage of structured & onstreet parking north of H Street.



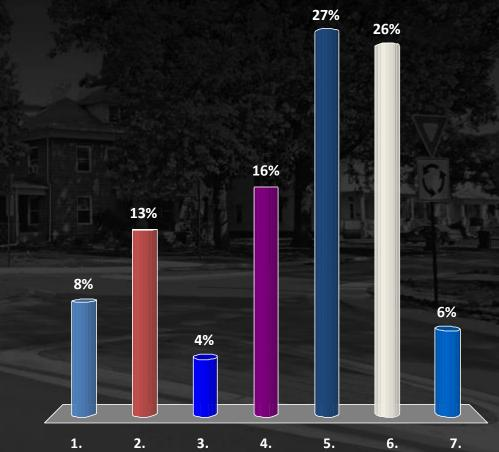
## DRAFT CONSENSUS ISSUES 04| BUILDING TYPES & OWNERSHIP

- Lack of new residential development in the neighborhood.
- High rentership and non-owner occupied housing.
- Large residential buildings subdivided into rentals.
- Slip-in apartments and low-quality rentals detract from the character.
- Absentee landlords unresponsive to neighborhood concerns.
- Many buildings in poor physical condition with deferred maintenance.
- Lack of restoration of historic homes.



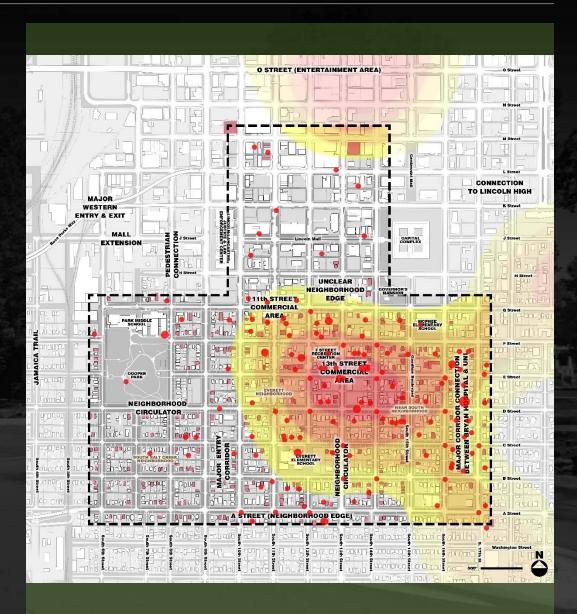
# 04 | Building Types & Ownership Pick your top 2 concerns!

- 1. Lack of new residential development in the neighborhood.
- 2. High rentership and non-owner occupied housing.
- 3. Large residential buildings subdivided into rentals.
- 4. Slip-in apartments and low-quality rentals detract from the character.
- 5. Absentee landlords unresponsive to neighborhood concerns.
- 6. Many buildings in poor physical condition with deferred maintenance.
- 7. Lack of restoration of historic homes.



## DRAFT CONSENSUS ISSUES 05| LIVABILITY, WELL-BEING, & SAFETY

- Generally, area perceived as unsafe.
- Problem properties, deteriorating conditions, and lack of building upkeep.
- Petty crime and illegal activities.
- Families with **domestic violence and substance abuse** problems.
- **Poor quality of light** at night contributes to an unsafe feeling.
- High rate of poverty with a median income of less than half that of the city.
- A high "transient" population and homelessness in Cooper Park.
- High percentage of non-English speakers.
- Lack of incentive for people at different stages of life within neighborhood.
- Lack of amenities and housing for **multigenerational living**.



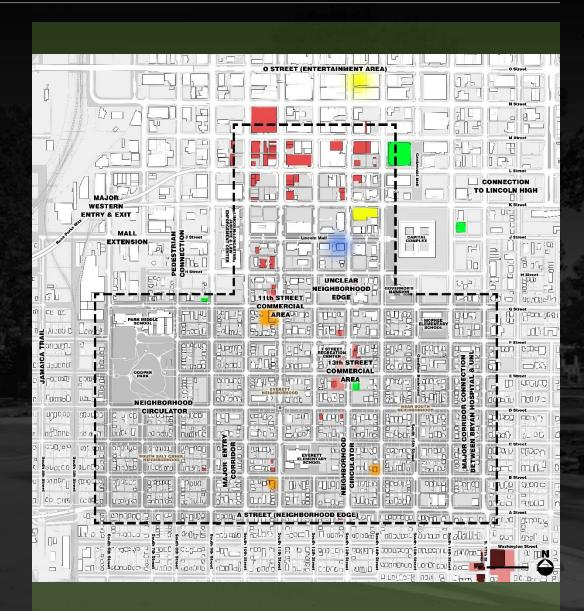
# 05 | Livability, Well-Being & Safety Pick your top 2 concerns!

- 1. Generally, area perceived as unsafe.
- 2. Problem properties, deteriorating conditions, and lack of building upkeep.
- 3. Petty crime and illegal activities.
- 4. Families with domestic violence and substance abuse problems.
- 5. Poor quality of light at night contributes to an unsafe feeling.
- 6. High rate of poverty with a median income of less than half that of the city.
- 7. A high "transient" population and homelessness in Cooper Park.
- 8. High percentage of non-English speakers.
- 9. Lack of incentive for people at different stages of life within neighborhood.
- 10. Lack of amenities and housing for multigenerational living.



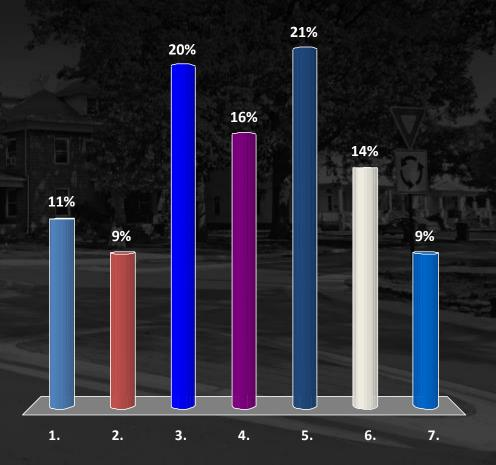
## DRAFT CONSENSUS ISSUES 06| COMMUNITY SERVICES, AMENITIES, & HEALTH

- **Insufficient medical services** in the neighborhood.
- Insufficient access to health insurance.
- Low food security and lack access to quality food.
- Lack of recreational and entertainment amenities.
- Lack of neighborhood services and retailing.
- Low-quality, second tier convenience retailing.
- Lack of awareness and access to regional social services.



# 06 | Community Services, Amenities & Health Pick your top 2 concerns!

- 1. Insufficient medical services in the neighborhood.
- 2. Insufficient access to health insurance.
- 3. Low food security and lack access to quality food.
- 4. Lack of recreational and entertainment amenities.
- 5. Lack of neighborhood services and retailing.
- 6. Low-quality, second tier convenience retailing.
- 7. Lack of awareness and access to regional social services.



### DRAFT CONSENSUS ISSUES 07| ARTS, CULTURE, & EDUCATION

- Disproportionate number of residents without a college degree.
- Lack of a skilled workforce and minimal educational attainment.
- Educationally accessible jobs to SoDo residents are physically less accessible.
  - Historical buildings and resources.



45%

2.

27%

1.

27%

3.

# 07 | Arts, Culture & Education Pick your top 2 concerns!

- Disproportionate number of residents without a college degree.
- 2. Lack of a skilled workforce and minimal educational attainment.
- 3. Educationally accessible jobs to SoDo residents are physically less accessible.

### DRAFT CONSENSUS ISSUES 08| OPPORTUNITY, INNOVATION, & PROSPERITY

- Difficult **job accessibility** for SoDo residents.
- Few SoDo residents both live and work within the neighborhood.
- Insufficient amount of white collar jobs available.
- Disconnect between placing graduating student population and local job opportunities.
- **Concentration of lower property values** than the city as a whole.
- Low home values create the challenge of stabilizing property values throughout the neighborhood.
- Low housing values compared to other Lincoln neighborhoods.
- Lack of subsidized and affordable housing.
- High costs for repair and rehab of older historic properties.



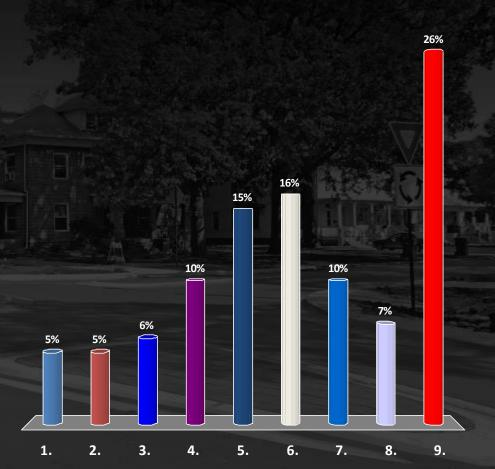
\$15K-\$40K

\$40K or more

\$15K or less

# 08 | Opportunity, Innovation & Prosperity Pick your top 2 concerns!

- 1. Difficult job accessibility for SoDo residents.
- 2. Few SoDo residents both live and work within the neighborhood.
- 3. Insufficient amount of white collar jobs available.
- 4. Disconnect between placing graduating student population and local job opportunities.
- 5. Concentration of lower property values than the city as a whole.
- 6. Low home values create the challenge of stabilizing property values.
- 7. Low housing values compared to other Lincoln neighborhoods.
- 8. Lack of subsidized and affordable housing.
- 9. High costs for repair and rehab of older historic properties.



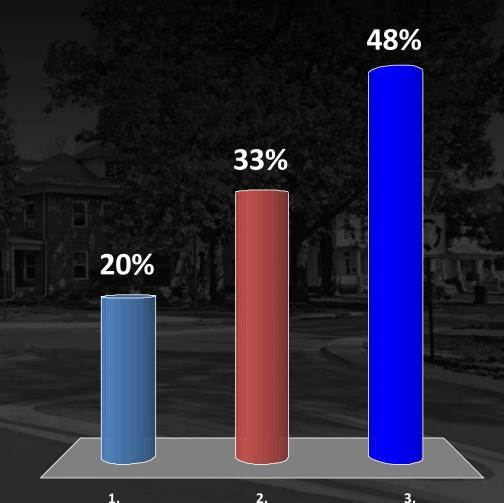
## DRAFT CONSENSUS ISSUES 09| GOVERNANCE, MANAGEMENT, & FUNDING

- Lack of a true community development corporation (CDC).
- Fractured community.
- Lack of investment.

	a set of set														
	B	-												Btreet	
	/ /														at contra
- #í	'nΠ	明			-								LS		
	N N								ieg i				다범	itroot	
E Rospinster				J Street											F
				H Street				<del>8</del> 5	िन्दः शिरिष्			]e			
ເປັນ 0 ແຫຼງ.		e	Fint 1			3.00	Eng	8	(j)ľ					UC (CC) L	
ם ממבניק, ח			Ŧ	111" 81		20 E		म्प्रम् सिंखनी	 7 1						-1
ມີ ມີກາງທະບຸບ ມີກາງທະບຸບ	2 Corago			Bide Contraction					HOY LE						
		b-\$		Щ. С.,	23-0-0			Sino - IFois a	1],,1, 	ADRUP Z	້ອງກາວເອງ	Peril B Ba FB		acpudo Noniac	
	כלויכת		Prqua Subo Dr				п=п Econ	gunensi Bunensi	वत्मर्वे	BUD-C	20209	aler Aler Aler Aler Aler Aler Aler Aler A		itroot	
alaíocal d			UTH SALT CRE					Foolan Dal	indină Dupusti Pirini		שנים חך   קרים חך	रिष्णभु	apat)	ireet CCCS	
		angara Angara	alerory grouput	Brond Brond	문학물	<u>c</u> =m3						<u> 동</u> 양(6) 동양(6)	J RAN		0 0
	10040	Dianala Dianala	음hite 기 이 년	Bellobal Seconda	joon g Laong	B.Co.ol B.	jān 18 Par s		DLOT DCOT	700-000 2000-000					
	Li	and and a		Cuglape										Col D	
LEGEND SOUTH SALT CREEK PVSRSTT NOAT SOUTH	100					jahug Jahug				בכקטוסטב מטלפתטסני קרסלנימט ש	101000112		•		a e ba

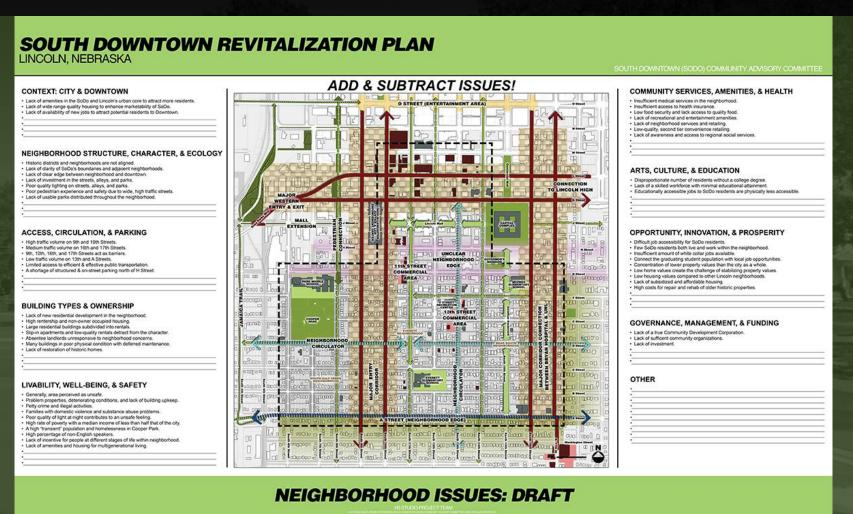
# 09 | Governance, Management & Funding Pick your top 2 concerns!

- 1. Lack of a true Community Development Corporation (CDC).
- 2. Fractured community.
- 3. Lack of investment.



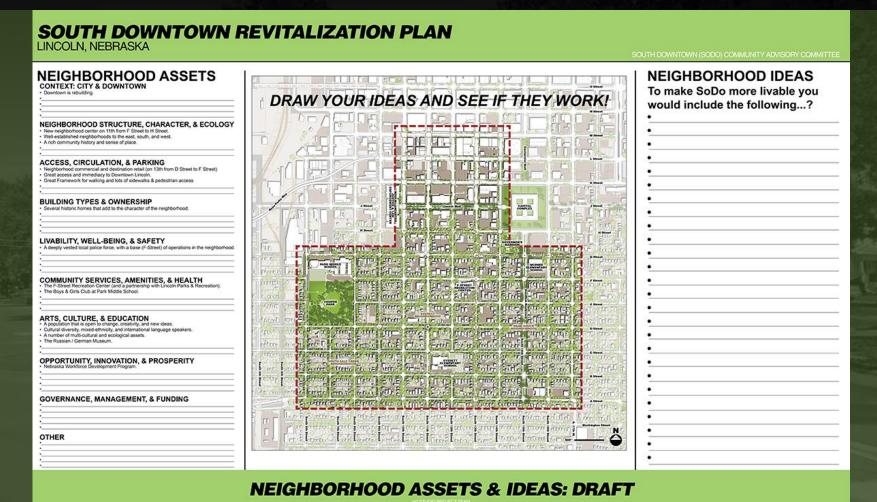
# WORK SESSION ISSUES, ASSETS, IDEAS

### DRAFT ISSUES WORK-BOARDS



PREPARED BY HS

#### DRAFT ASSETS & IDEAS WORK-BOARDS



# DISCUSSION & NEXT STEPS....